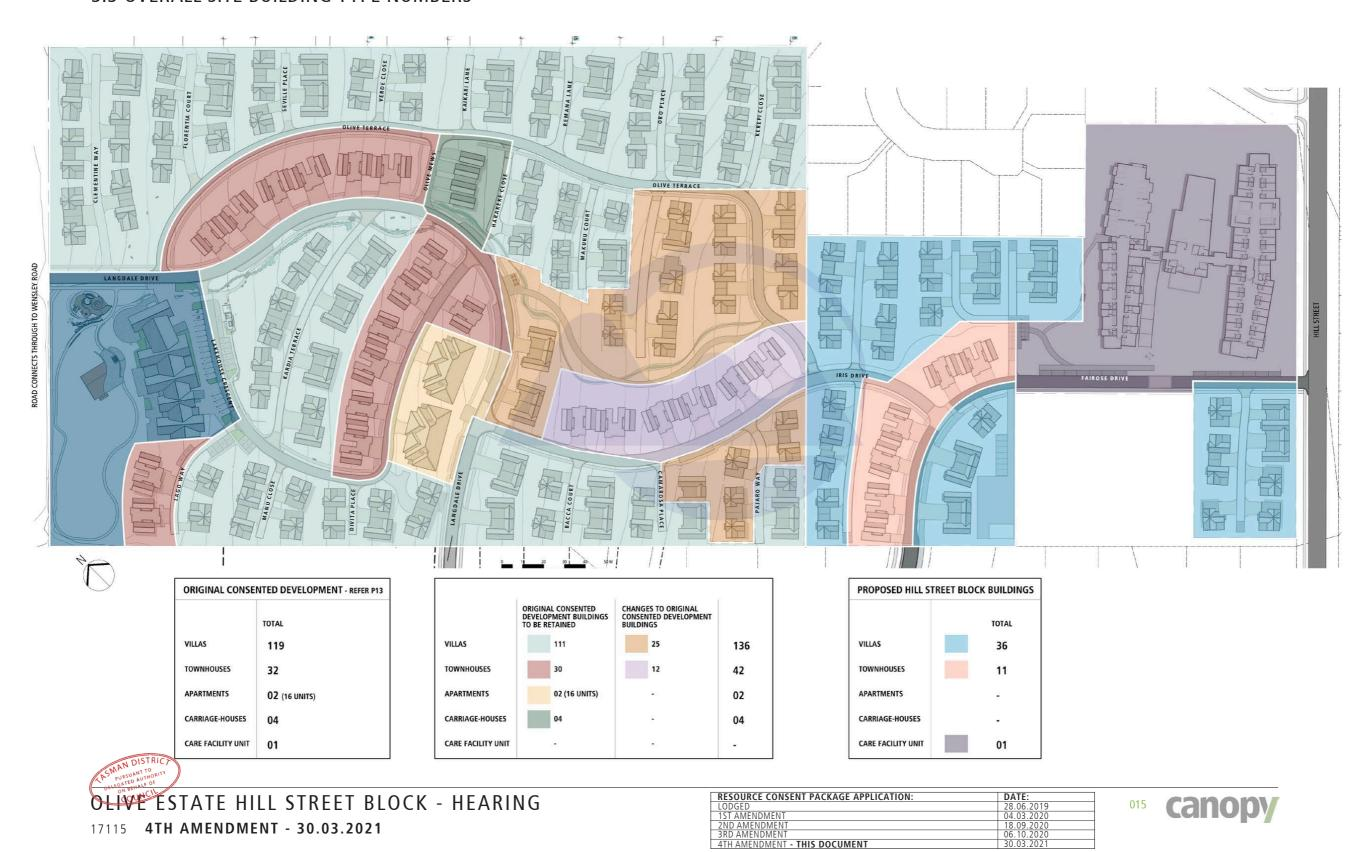


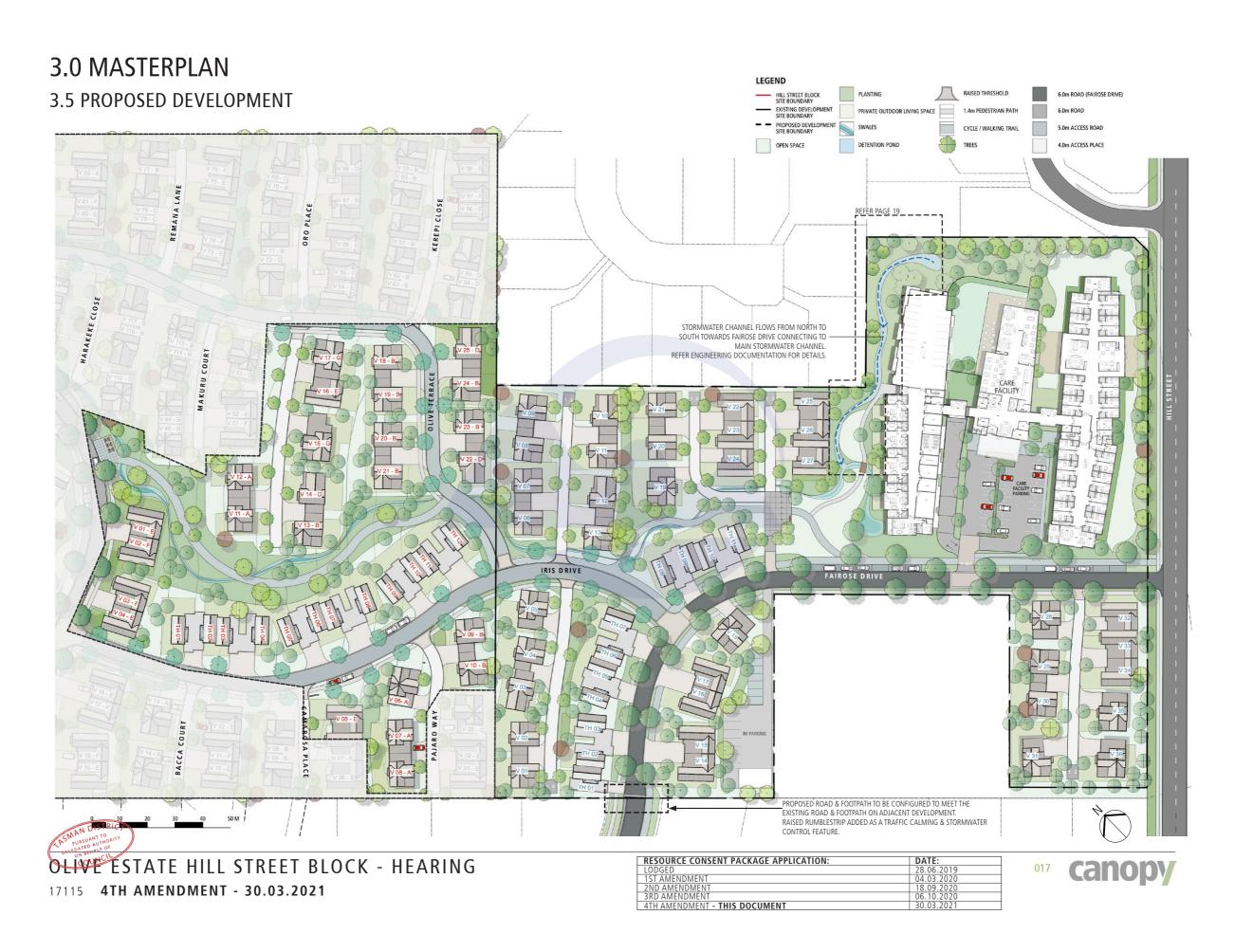
#### 3.3 OVERALL SITE BUILDING TYPE NUMBERS

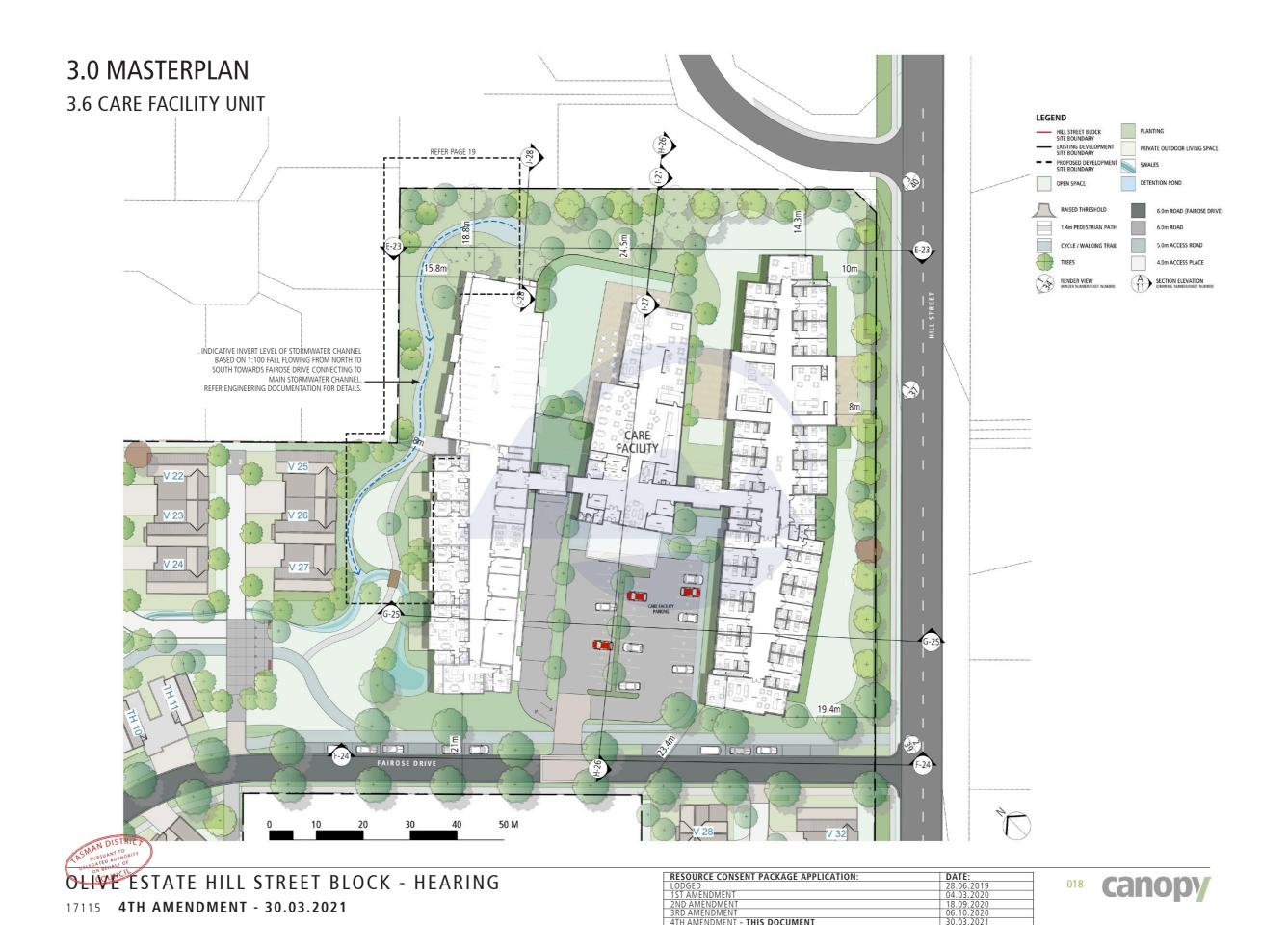


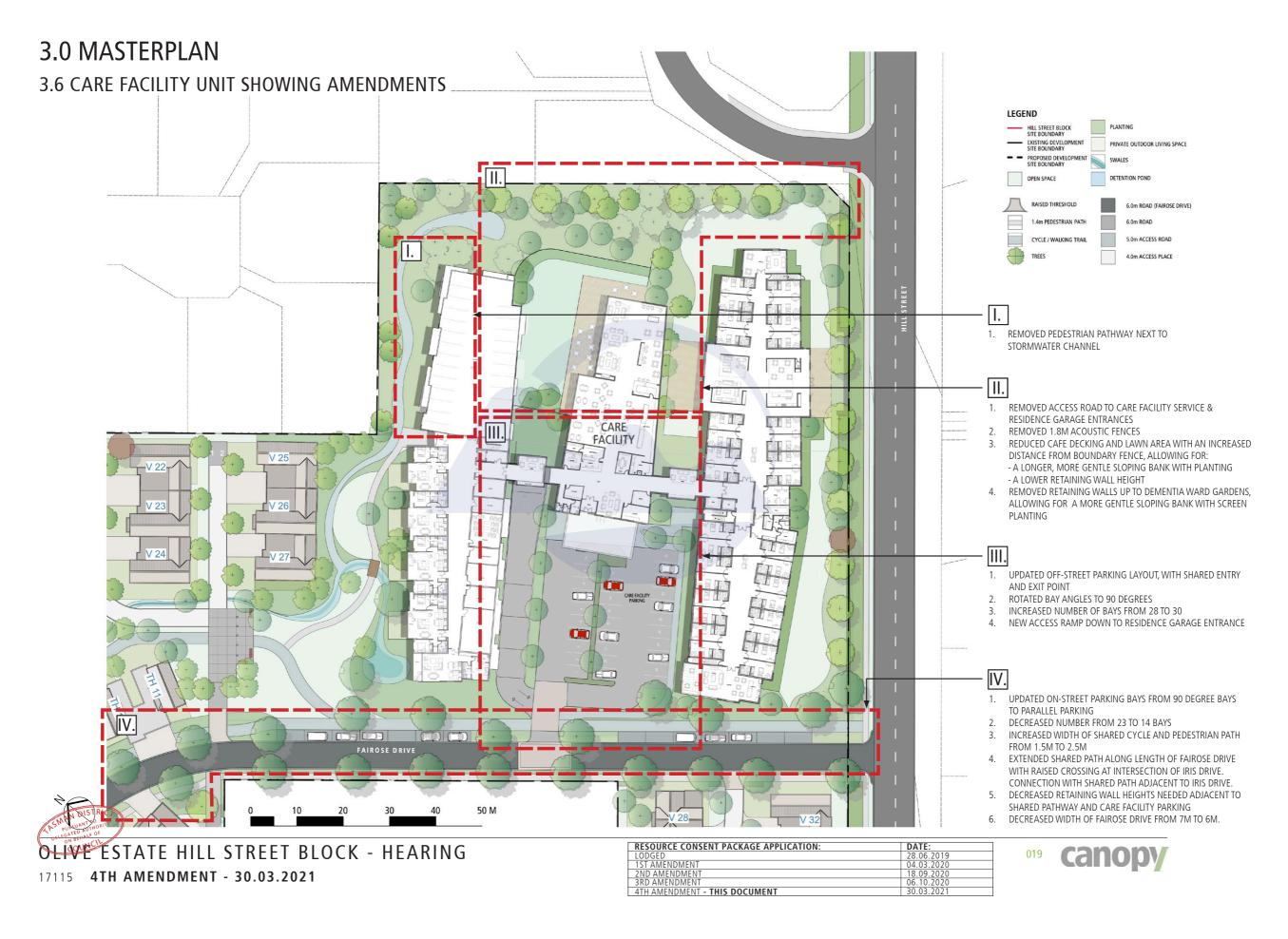
# 3.0 MASTERPLAN3.4 OVERALL SITE MASTERPLAN



Resource consent RM190790. Dated 24 June 2021.







#### 3.7 CARE FACILITY UNIT - OVERLAND FLOWPATH



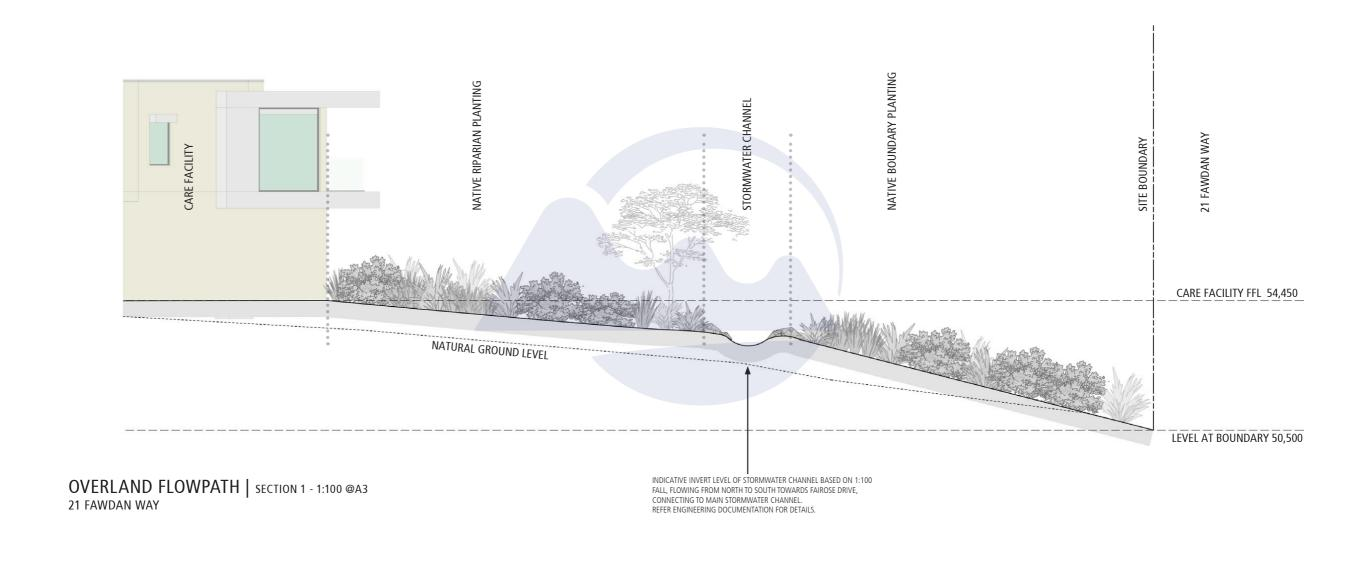
OLIVE ESTATE HILL STREET BLOCK - HEARING 17115 **4TH AMENDMENT - 30.03.2021** 

RESOURCE CONSENT PACKAGE APPLICATION:	DATE:
LODGED	28.06.2019
1ST AMENDMENT	04.03.2020
2ND AMENDMENT	18.09.2020
3RD AMENDMENT	06.10.2020
4TH AMENDMENT - THIS DOCUMENT	30.03.2021

# Approved plan A8

## 3.0 MASTERPLAN

#### 3.8 CARE FACILITY UNIT - OVERLAND FLOWPATH SECTIONS



OLIVE ESTATE HILL STREET BLOCK - HEARING 17115 **4TH AMENDMENT - 30.03.2021** 

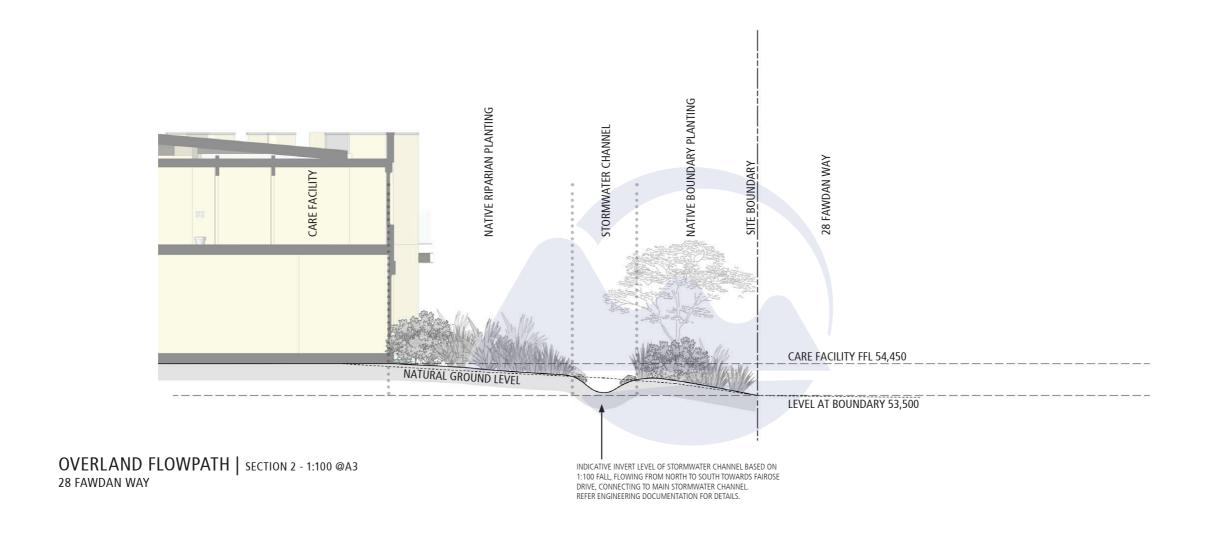
RESOURCE CONSENT PACKAGE APPLICATION:	DATE:
LODGED	28.06.2019
1ST AMENDMENT	04.03.2020
2ND AMENDMENT	18.09.2020
3RD AMENDMENT	06.10.2020
4TH AMENDMENT - THIS DOCUMENT	30.03.2021



# Approved plan A9

## 3.0 MASTERPLAN

#### 3.8 CARE FACILITY UNIT - OVERLAND FLOWPATH SECTIONS






RESOURCE CONSENT PACKAGE APPLICATION:	DATE:
LODGED	28.06.2019
1ST AMENDMENT	04.03.2020
2ND AMENDMENT	18.09.2020
3RD AMENDMENT	06.10.2020
4TH AMENDMENT - THIS DOCUMENT	30.03.2021



#### 3.9 CARE FACILITY UNIT - SECTION ELEVATION E-E



CARE FACILITY | SECTION ELEVATION E-E
NOTE: TREE SIZES ILLUSTRATED ON ELEVATIONS ARE BASED ON 10 YEARS OF
GROWTH FROM TIME OF PLANTING. SPECIES ON HILL STREET ARE TO BE SMALL
TO MEDIUM SIZED WITH TYPICAL MATURE HEIGHT OF 8.0m

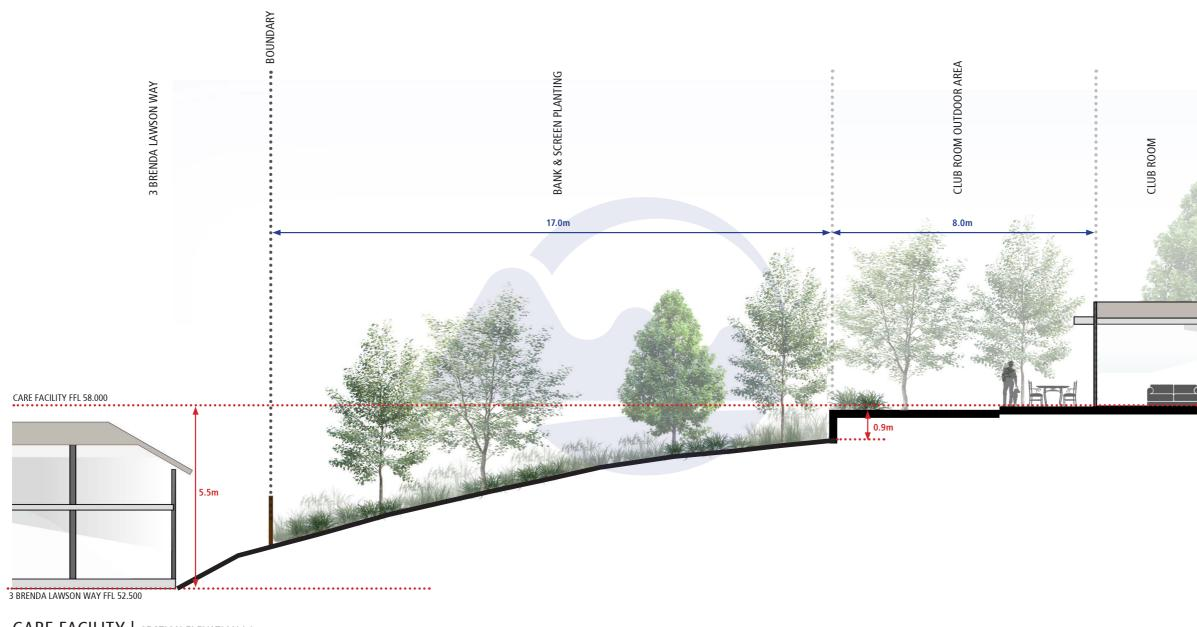
Note - care facility building elevation amended by care facility plans prepared by Weir Architecture (marked RM190790 B12 dated 16 December 2021)

added under consent order ENV-CHC-2021-83

OLIVE ESTATE HILL STREET BLOCK - HEARING 17115 4TH AMENDMENT - 30.03.2021

RESOURCE CONSENT PACKAGE APPLICATION:	DATE:
LODGED	28.06.2019
1ST AMENDMENT	04.03.2020
2ND AMENDMENT	18.09.2020
3RD AMENDMENT	06.10.2020
4TH AMENDMENT - THIS DOCUMENT	30.03.2021

# 3.0 MASTERPLAN 3.9 CARE FACILITY UNIT - SECTION ELEVATION I-I



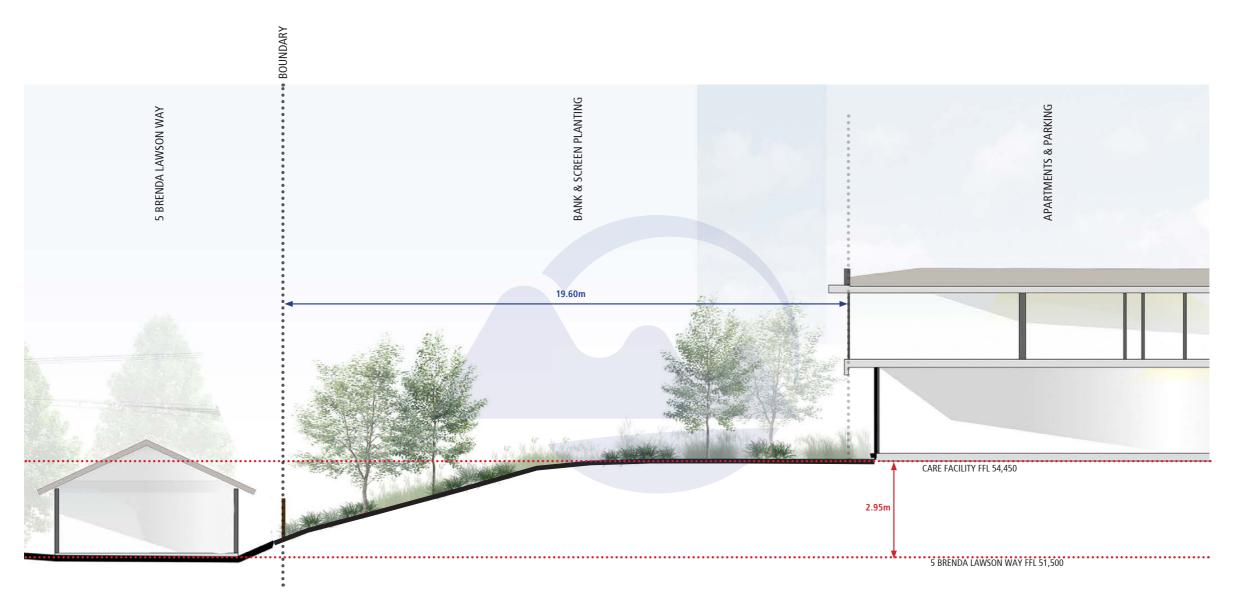
CARE FACILITY | SECTION ELEVATION I-I NOTE: TREE SIZES ILLUSTRATED ON ELEVATIONS ARE BASED ON 10 YEARS OF

GROWTH FROM TIME OF PLANTING. SPECIES ON HILL STREET ARE TO BE SMALL TO MEDIUM SIZED WITH TYPICAL MATURE HEIGHT OF 8.0m

OLIVE ESTATE HILL STREET BLOCK - HEARING 17115 **4TH AMENDMENT - 30.03.2021** 

RESOURCE CONSENT PACKAGE APPLICATION:	DATE:
LODGED	28.06.2019
1ST AMENDMENT	04.03.2020
2ND AMENDMENT	18.09.2020
3RD AMENDMENT	06.10.2020
4TH AMENDMENT - THIS DOCUMENT	30.03.2021

#### 3.9 CARE FACILITY UNIT - SECTION ELEVATION J-J

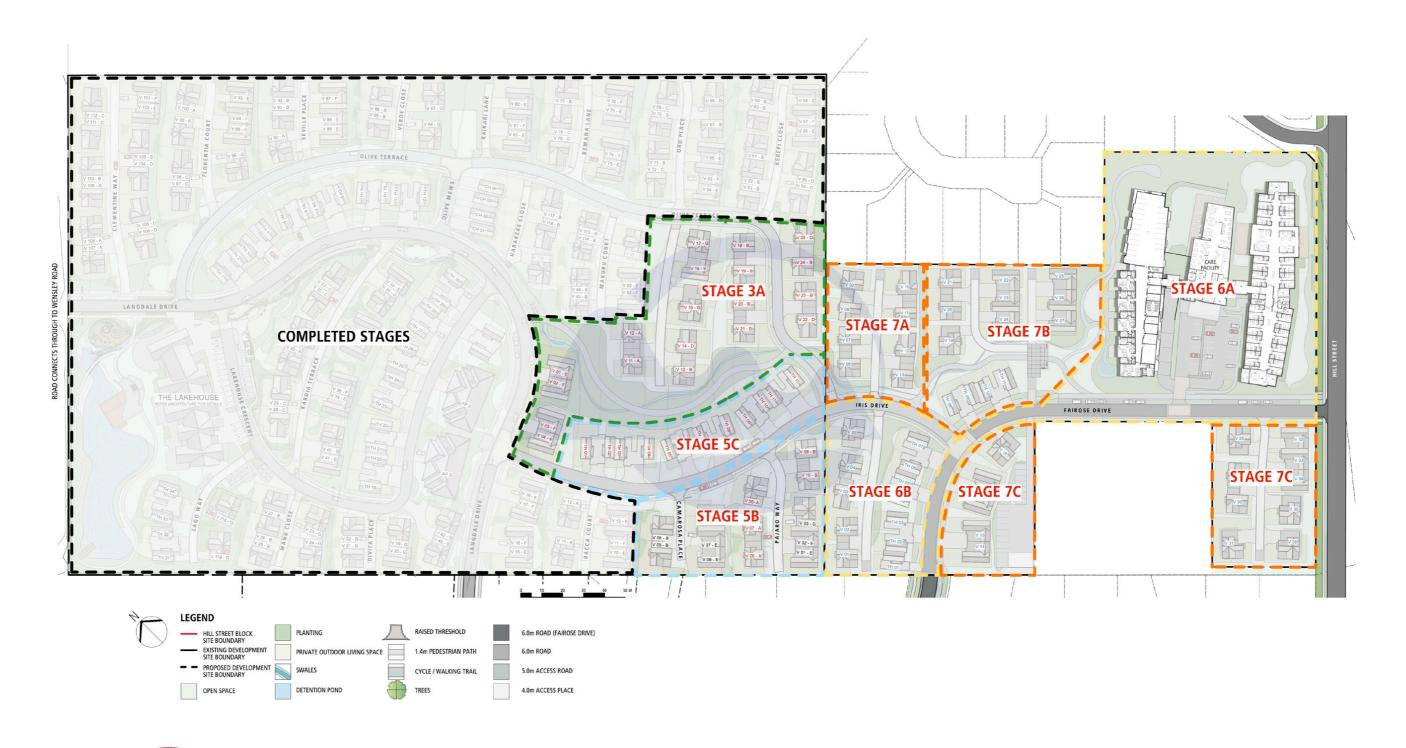


CARE FACILITY | SECTION ELEVATION J-J
NOTE: TREE SIZES ILLUSTRATED ON ELEVATIONS ARE BASED ON 10 YEARS OF
GROWTH FROM TIME OF PLANTING. SPECIES ON HILL STREET ARE TO BE SMALL
TO MEDIUM SIZED WITH TYPICAL MATURE HEIGHT OF 8.0m

OLIVE ESTATE HILL STREET BLOCK - HEARING 17115 **4TH AMENDMENT - 30.03.2021** 

RESOURCE CONSENT PACKAGE APPLICATION:	DATE:
LODGED	28.06.2019
1ST AMENDMENT	04.03.2020
2ND AMENDMENT	18.09.2020
3RD AMENDMENT	06.10.2020
4TH AMENDMENT - THIS DOCUMENT	30.03.2021

#### 3.10 CONSTRUCTION STAGING PLAN

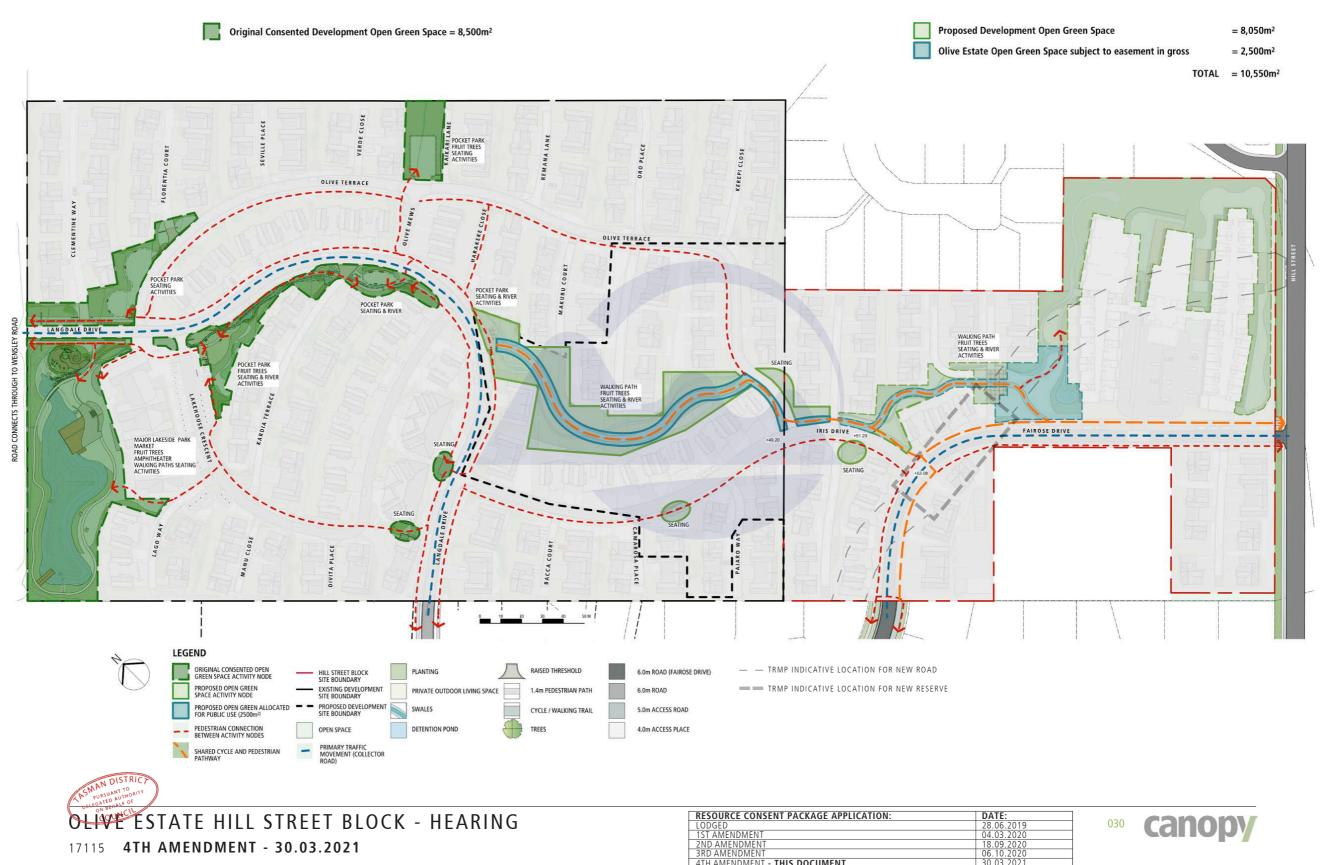


OLIVE ESTATE HILL STREET BLOCK - HEARING

17115 4TH AMENDMENT - 30.03.2021

RESOURCE CONSENT PACKAGE APPLICATION:	DATE:
LODGED	28.06.2019
1ST AMENDMENT	04.03.2020
2ND AMENDMENT	18.09.2020
3RD AMENDMENT	06.10.2020
4TH AMENDMENT - THIS DOCUMENT	30.03.2021

#### 3.11 OPEN SPACE PLAN - OVERALL SITE



# 3.0 MASTERPLAN 3.12 PRIVATE SPACE PLAN - PROPOSED DEVELOPMENT **LEGEND** 5.0m ACCESS ROAD 4.0m ACCESS PLACE IRIS DRIVE OLIVE ESTATE HILL STREET BLOCK - HEARING canopy

17115 4TH AMENDMENT - 30.03.2021

